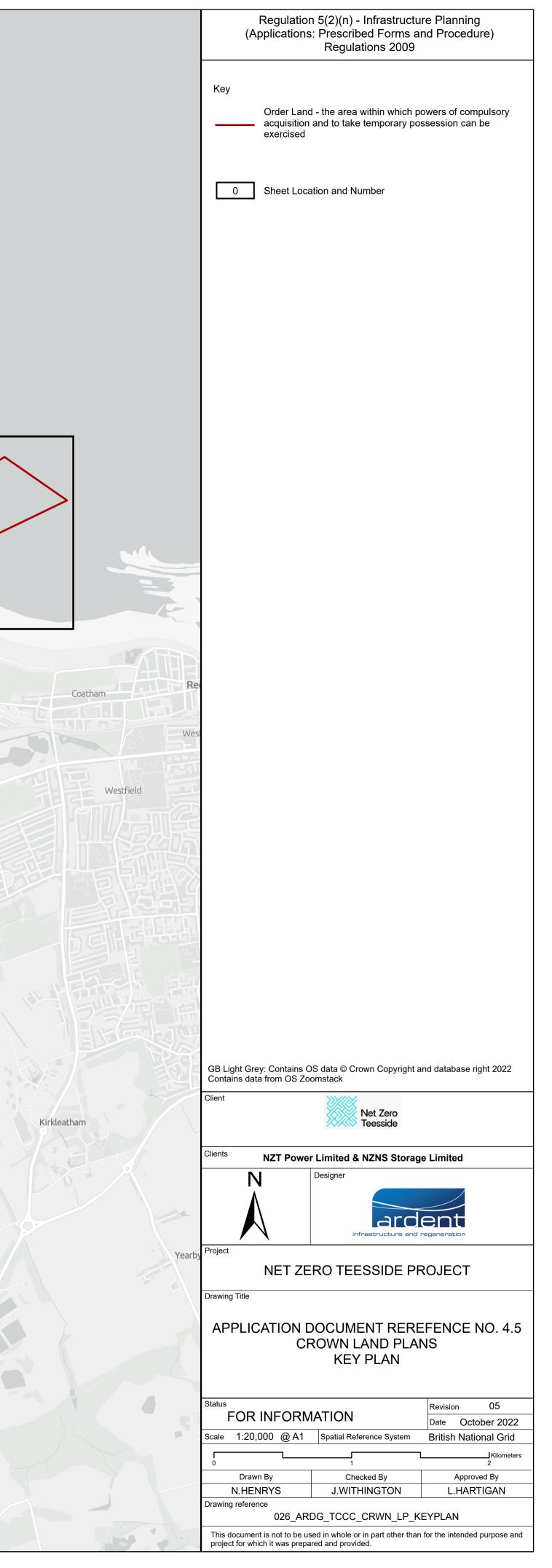
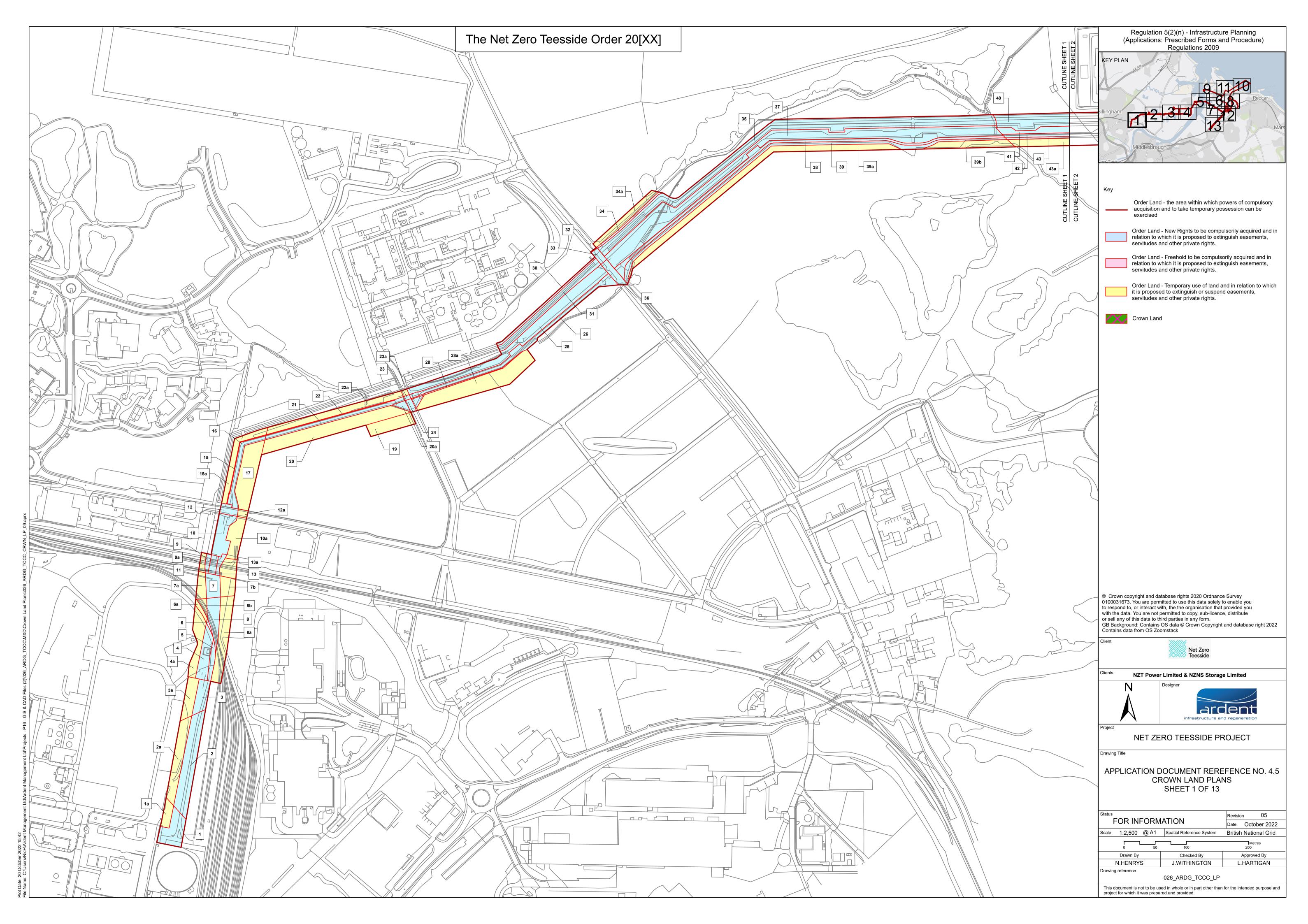
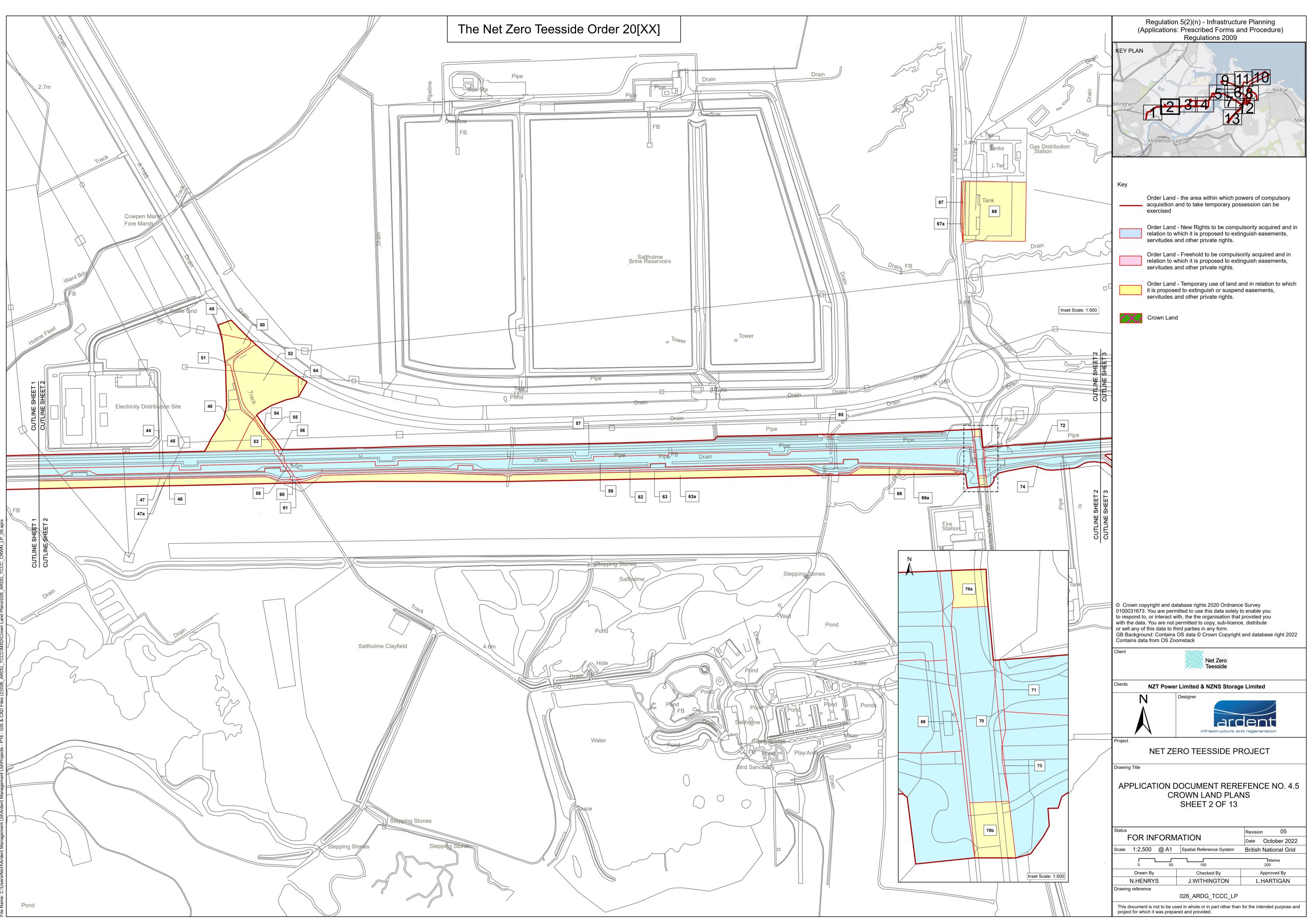


The Net Zero Teesside Order 20[XX] 10 6 5 8 Dormanstown 4 12 South Bank Grangetown Wilton Lazenby Wilton Village

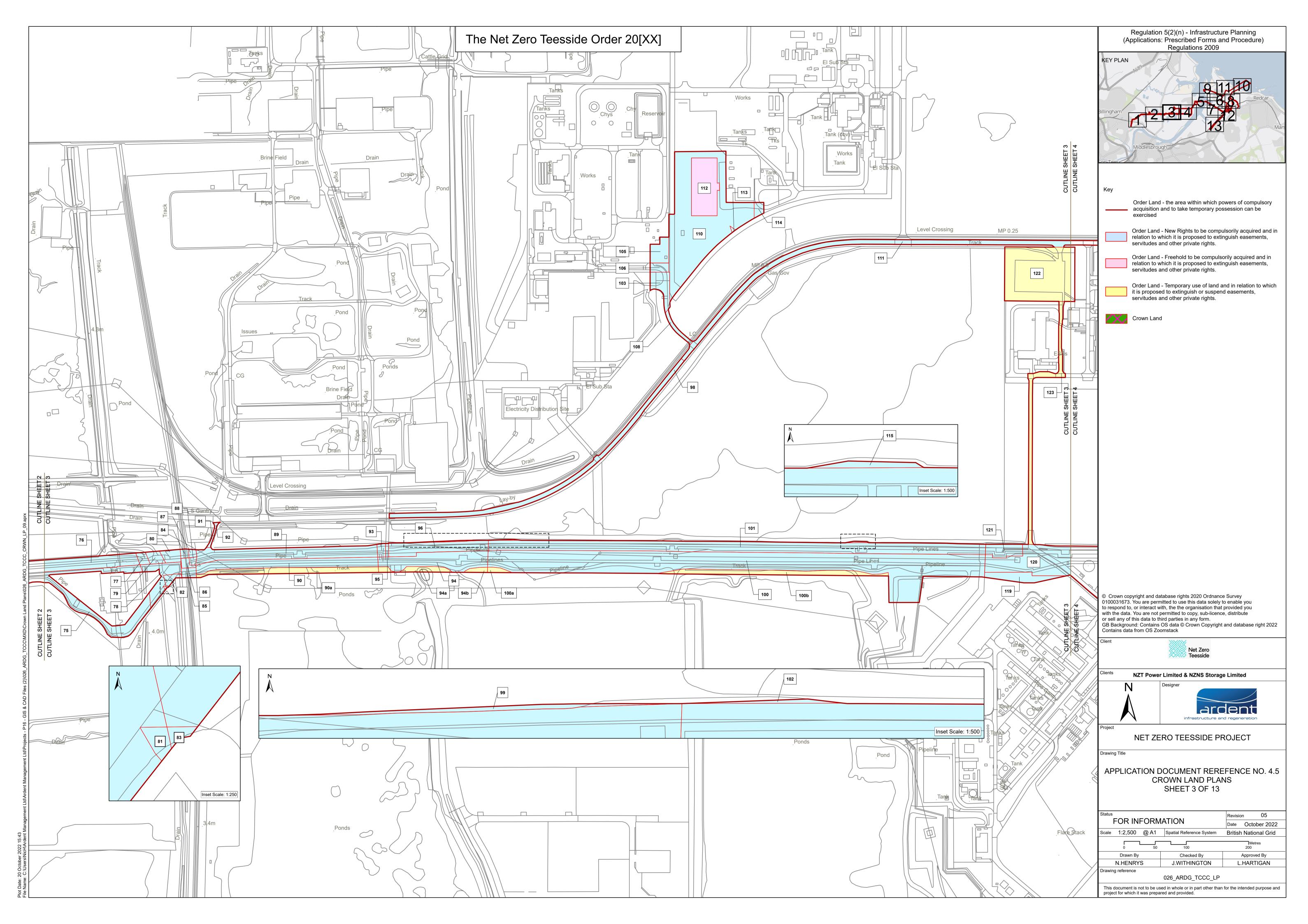
Teesville

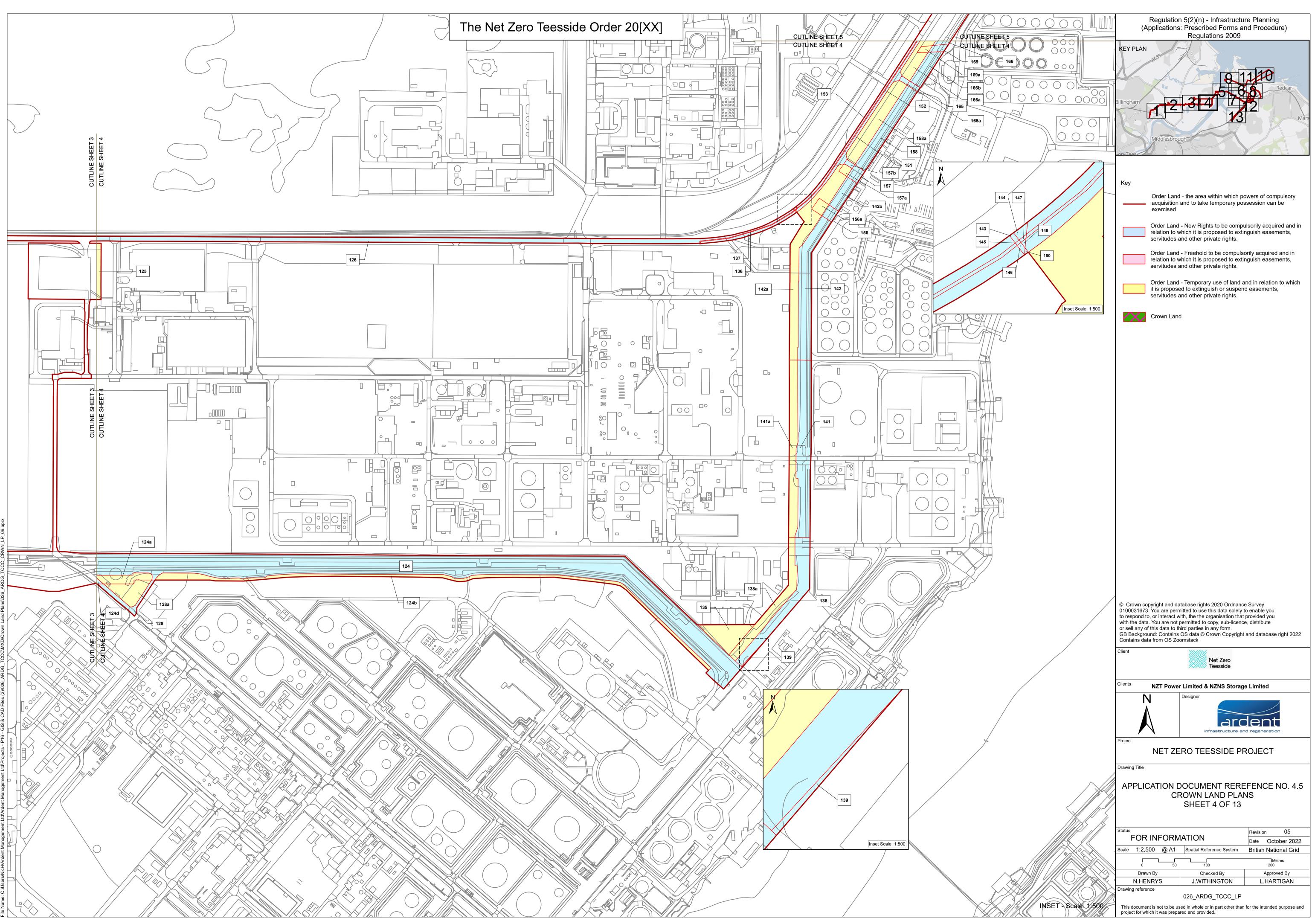




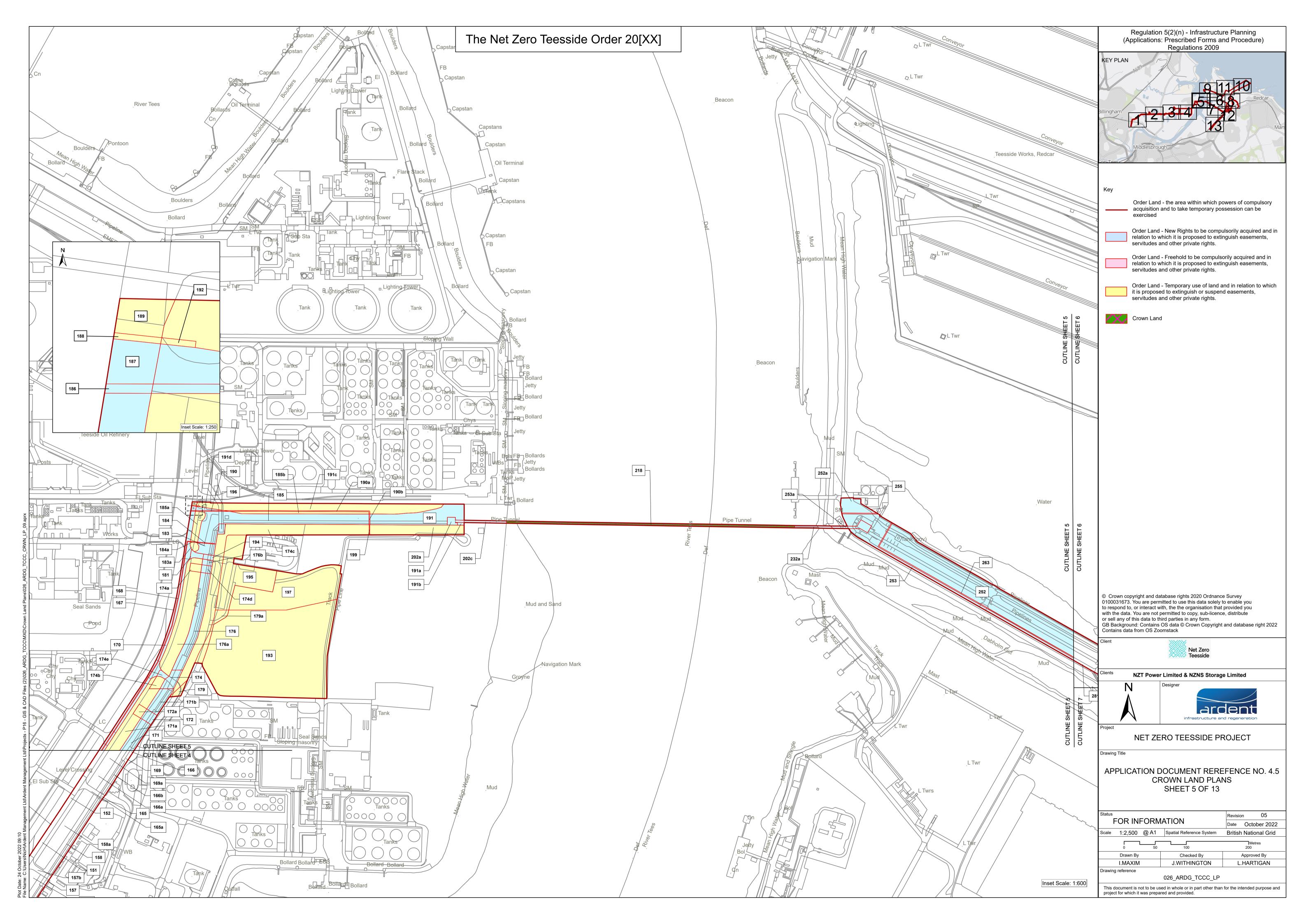


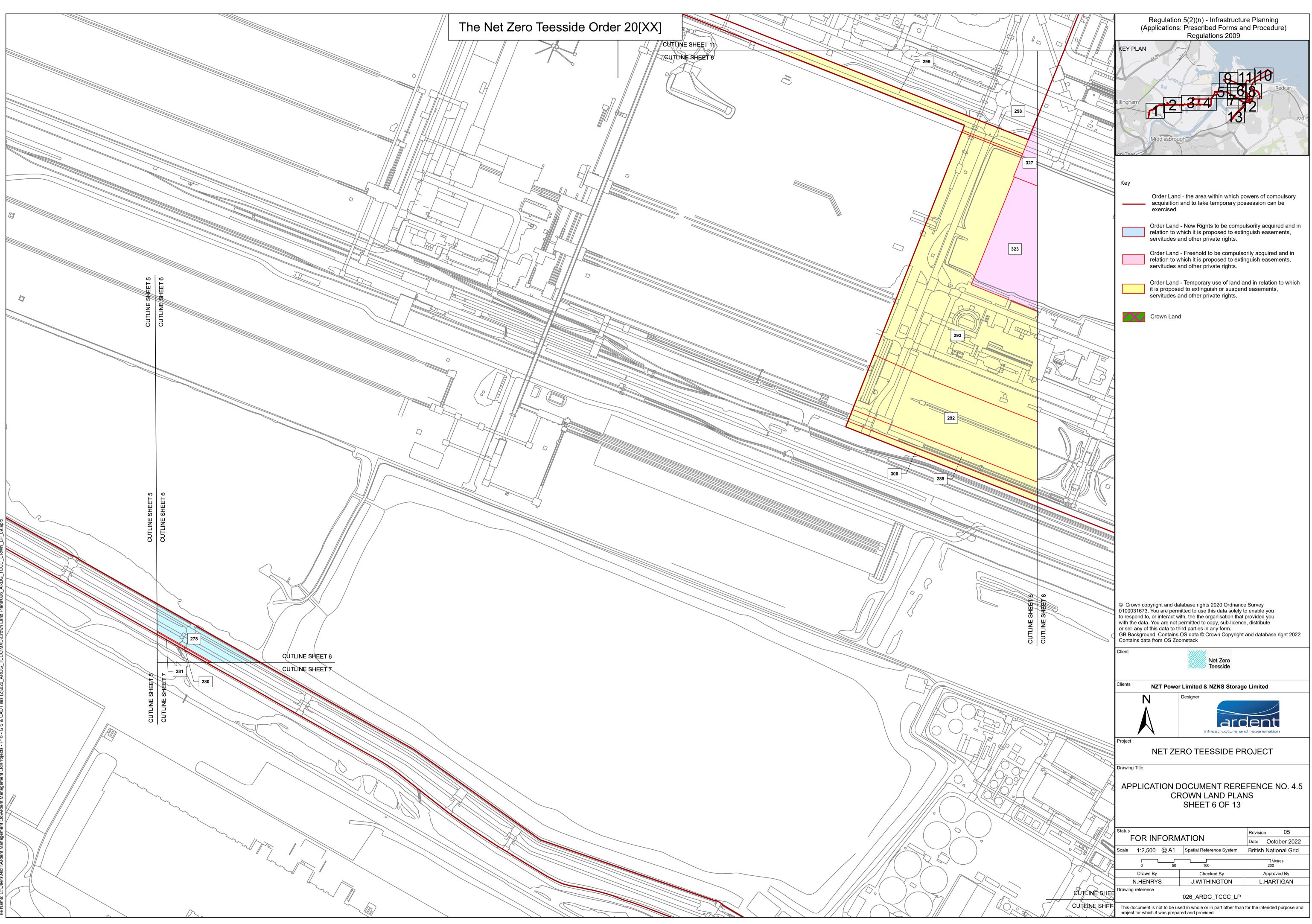
Plot Date: 20 October 2022 15:42 Tilo Nume: CultorereNic-UNrefort Monordement I tell Ardent Monordement I tell Dreicete D16 CIS & CAD Eiles /2\\076 ADDC T

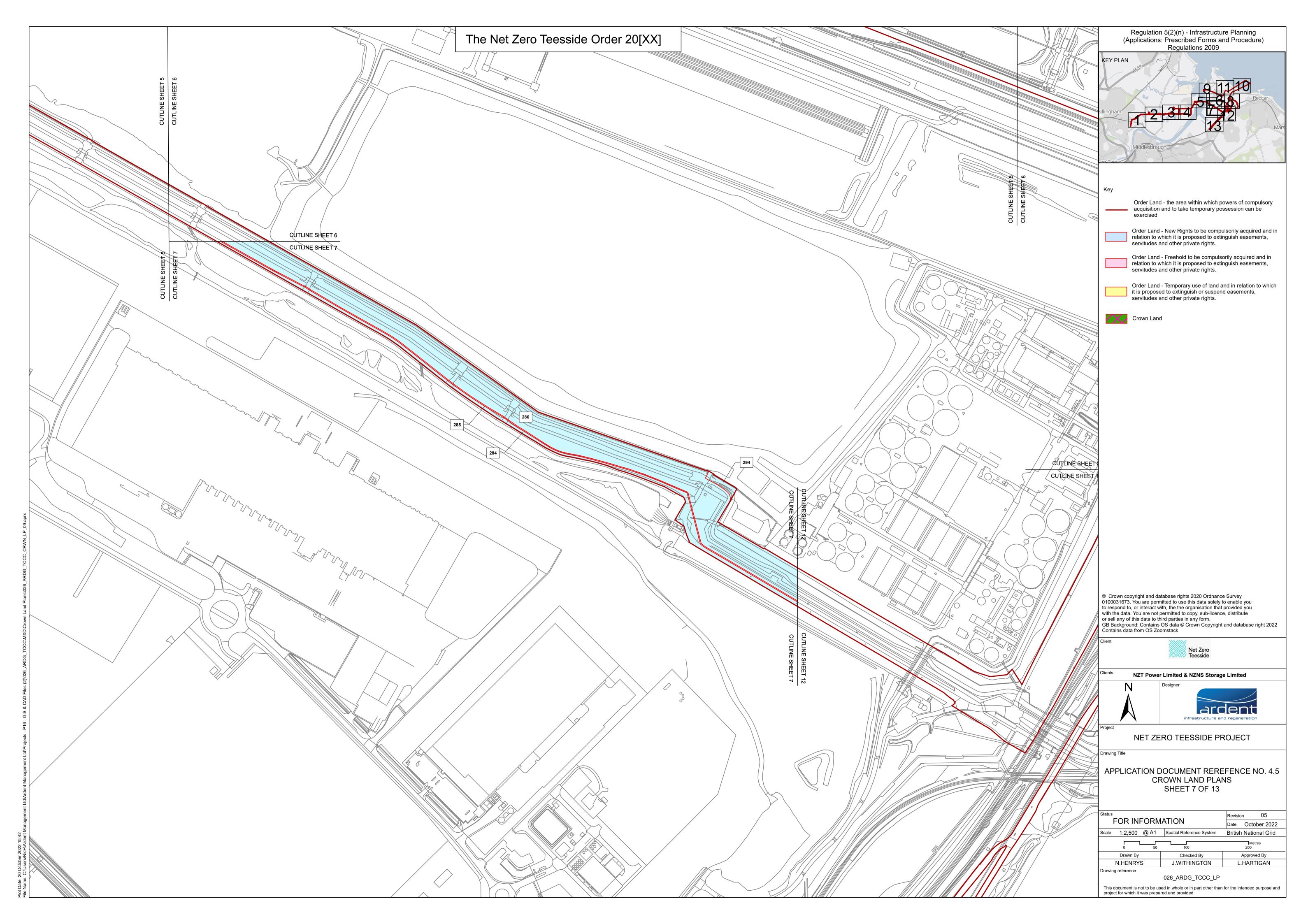


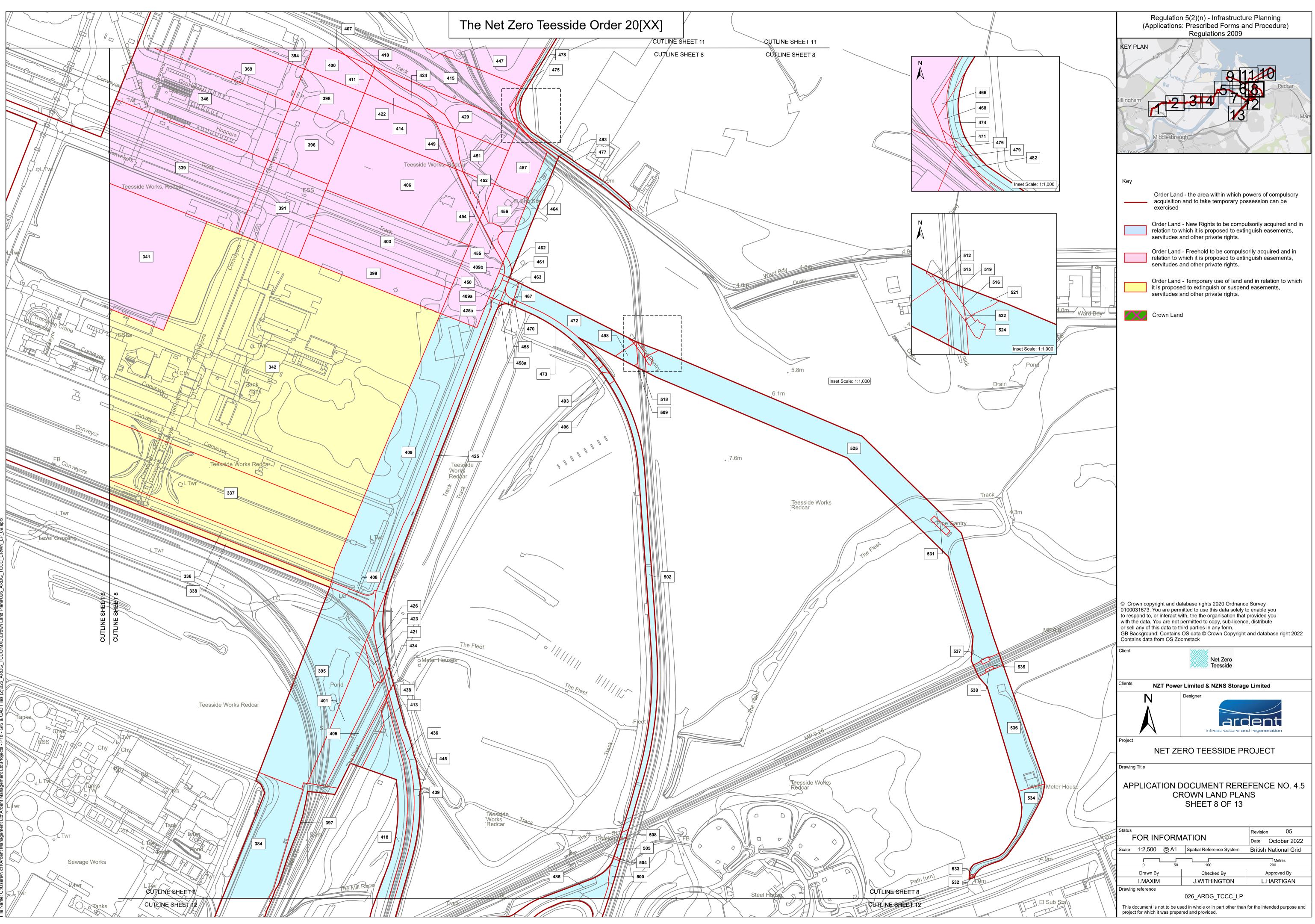


Plot Date: 20 October 2022 15:43 File Name: C:\Users\NicH\Ardent Management Ltd\Ardent Management Ltd\Projects - P16 - GIS & CAD Files (2)\026 ARDG TCCC\MXD\Crown Land Pla

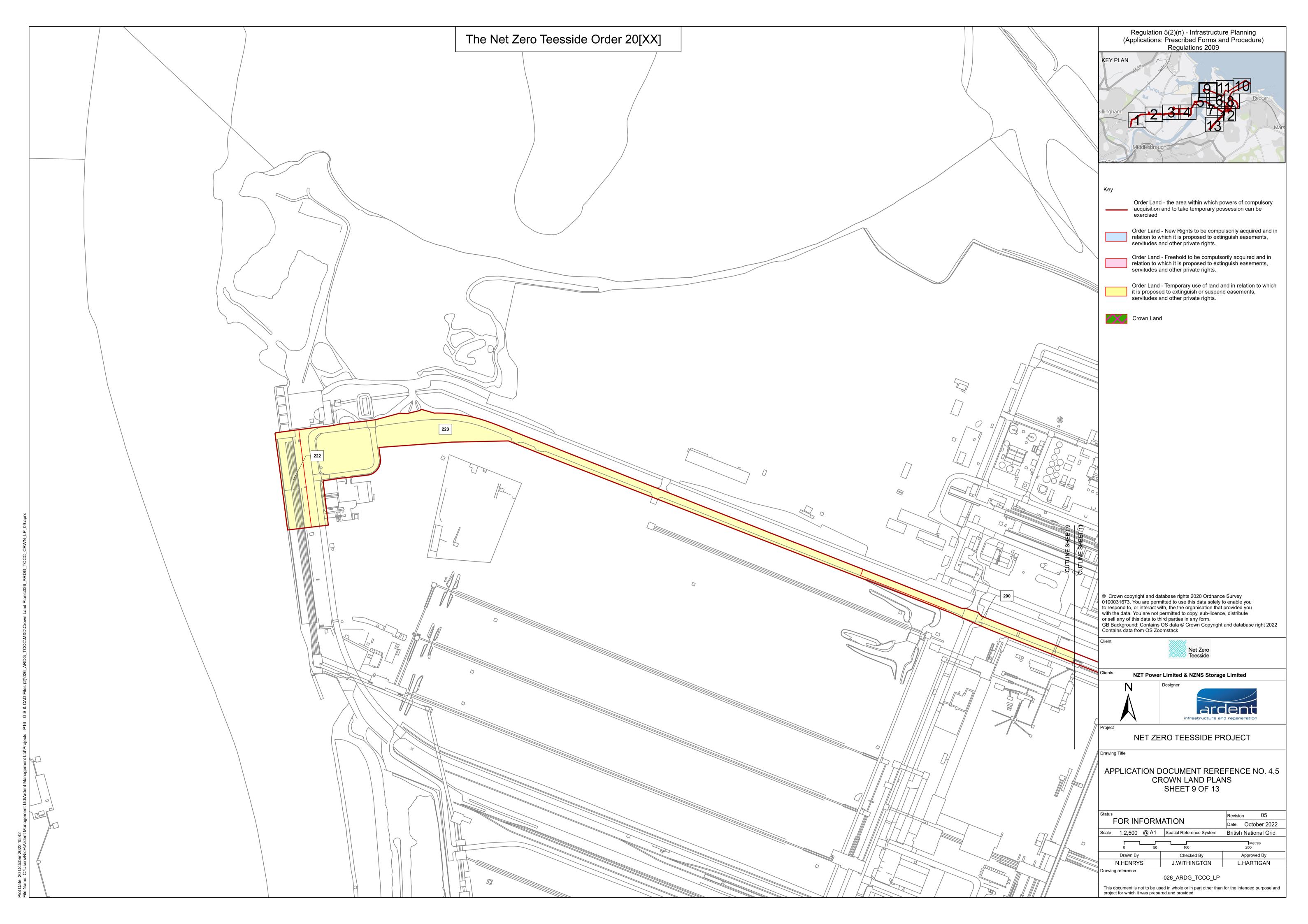








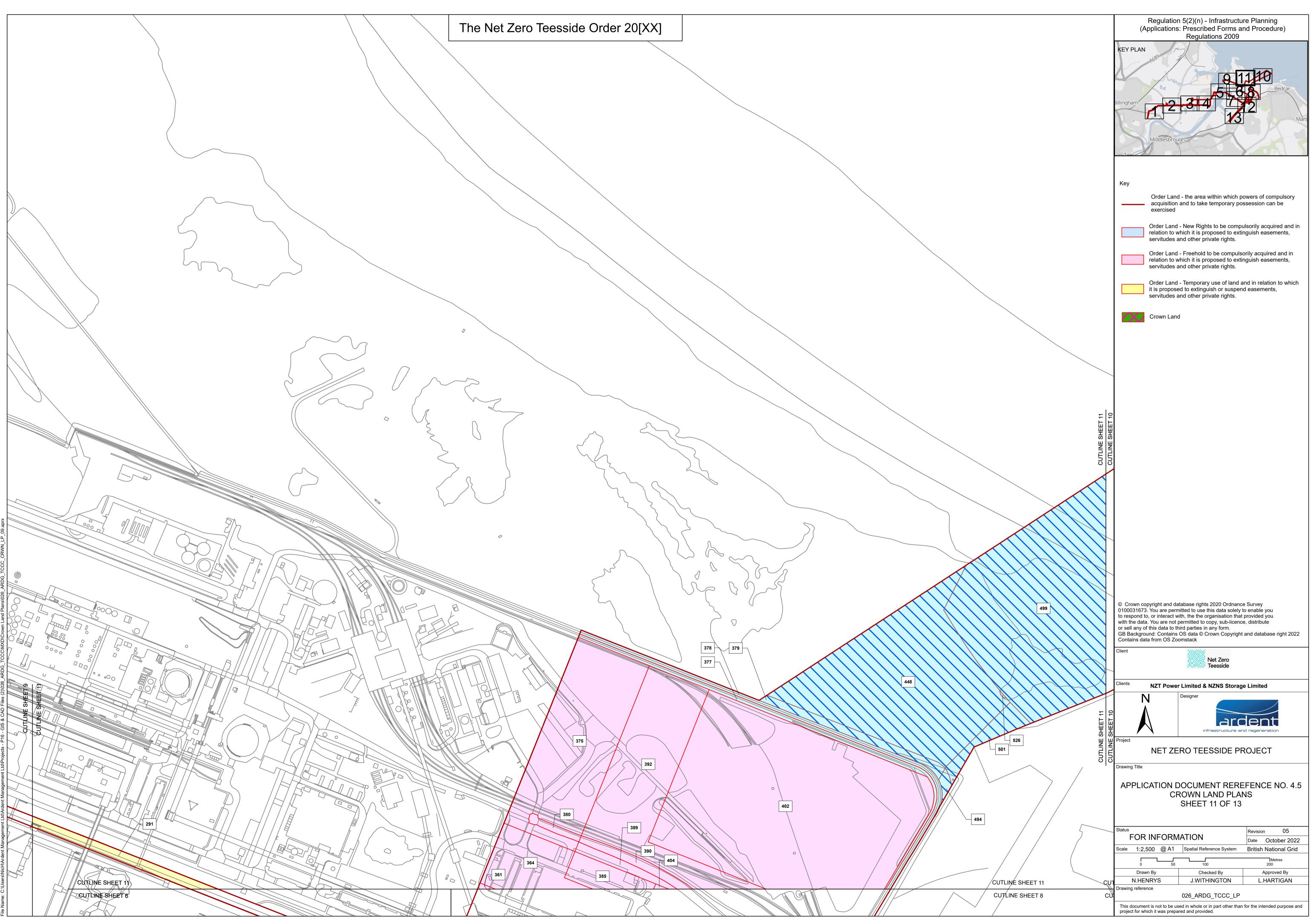
Plot Date: 20 October 2022 15:45



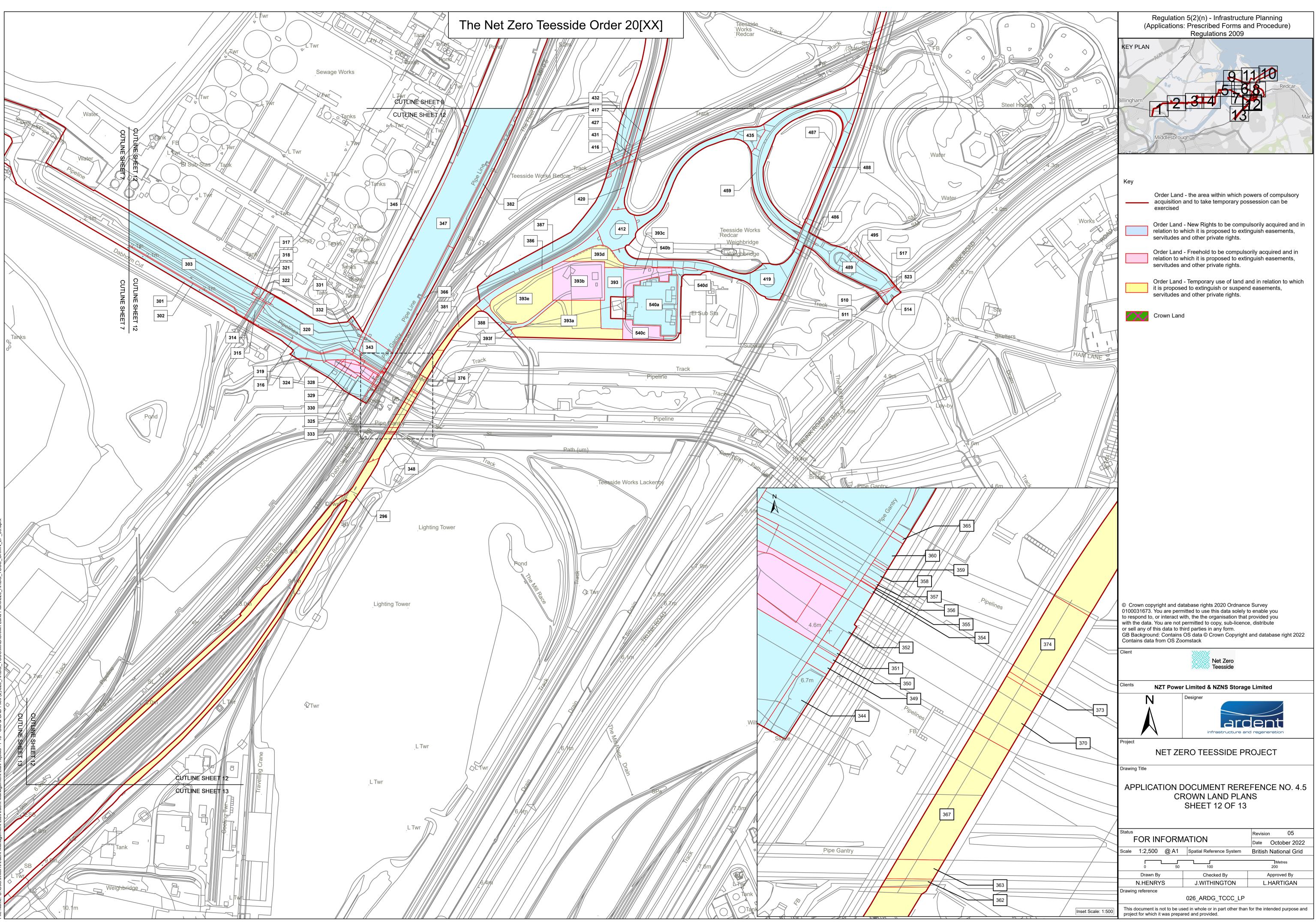


| Regulation 5(2)(n) - Infrastru (Applications: Prescribed Forms | s and Procedure) |
|--|------------------------------|
| Regulations 200 KEY PLAN | 19 |
| Billingham | 1110 Redcar |
| OD-Tees | 3-0-0- |
| | |
| Key Order Land - the area within whic acquisition and to take temporary exercised | |
| Order Land - New Rights to be co relation to which it is proposed to servitudes and other private rights | extinguish easements, |
| Order Land - Freehold to be comp relation to which it is proposed to servitudes and other private rights | extinguish easements, |
| Order Land - Temporary use of lar it is proposed to extinguish or sus servitudes and other private rights | pend easements, |
| Crown Land | |
| | |
| | |
| | |
| | |
| | |
| | |
| | |
| | |
| | |
| | |
| | |
| | |
| | |
| | |
| | |
| | |
| | |
| © Crown copyright and database rights 2020 Ordn 0100031673. You are permitted to use this data sol to respond to, or interact with, the the organisation | ely to enable you |
| with the data. You are not permitted to copy, sub-lic or sell any of this data to third parties in any form. | ence, distribute |
| GB Background: Contains OS data © Crown Copyr Contains data from OS Zoomstack | ignt and database right 2022 |
| Client Net Zero Teesside | |
| | |
| Clients NZT Power Limited & NZNS Sto | rage Limited |
| | |
| | dent |
| Project infrastructur | e and regeneration |
| NET ZERO TEESSIDE | PROJECT |
| Drawing Title | |
| APPLICATION DOCUMENT RE CROWN LAND PL SHEET 10 OF | ANS |
| Status | Revision 05 |
| FOR INFORMATION | Date October 2022 |
| Scale 1:2,500 @ A1 Spatial Reference System | Metres |
| 0 50 100 Drawn By Checked By DUUSNEX DMUTUNESCOME | 200 Approved By |
| N.HENRYS J.WITHINGTON Drawing reference | L.HARTIGAN |
| 026 ARDG TCCC | |

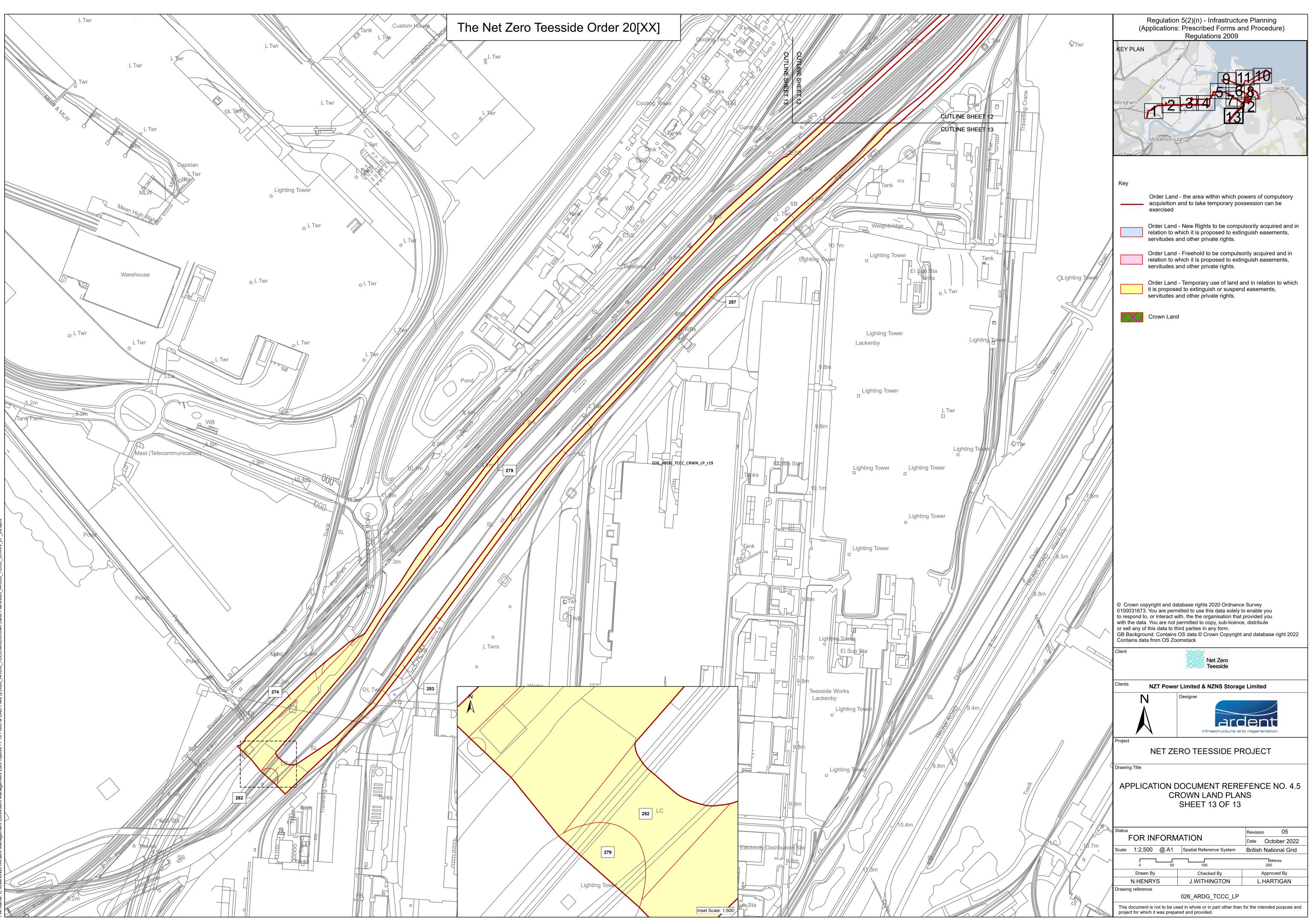
This document is not to be used in whole or in part other than for the intended purpose and project for which it was prepared and provided.



Date: 20 October 2022 15:42 Name: C:\|IsersNicHArclent Management | td\Arclent Management | td\Projects - P16 - GIS & CAD Files (2)\026 ARDG TCCC\MXD\Crown | ar



Plot Date: 20 October 2022 15:45 File Name: C:\Users\NicH\Ardent Management Ltd\Ardent Management Ltd\Projects - P16 - GIS & CAD Files (2)\026 ARDG TCCC\MXD\Crown Land Plans\026 ARDG TCCC CRWN



Plot Date: 20 October 2022 15:46 File Name: C.U.Isers/NicH/Ardent Management | td/)Projects - P16 - GIS & CAD Files /2)/026 ABDG TCCC/MXD/Crown | and Plans/026 ABDG TCCC CRWN | F